

Day Ride to Sutter Buttes and Capay Valley Lunch at Road Trip Bar & Grill Friday November 5th One Last Ride for 2021

The Breckons and Ernie Drake are leading a ride through the Sutter Buttes and Capay Valley on Friday November 5th. If you would like to join us, get a close up view of the Sutter Buttes and Capay Valley, and have a fun lunch, bring your sports car and come along. We will leave from Orchard Creek at 9:30 am.

To Sign Up Send an Email to Tom Breckon

(Email Address is in the Roster)

Our stop for lunch will be at the Road Trip Bar & Grill in Capay. This restaurant is wonderful. We passed by numerous times but tried it only after Dan Roberts recommended it. What a surprise! Despite its unassuming exterior, the inside is country-western motif, bright, clean and fun. The service was great. It has a fairly large menu to choose from, and the food is good. It has 4 ½ stars on both Yelp and TripAdvisor. Wish we tried it sooner!

This road trip will be in three segments, staying on the smaller roads as much as possible.

- First, we will head north from Orchard Creek through Nicolas, Mt. Vernon and through the Sutter Buttes, and stop at Granzella's in Williams for a break (about 1 hour 40 min).
- Then we will continue west on Hwy 20 and south through Capay Valley on Hwy 16 to the Road Trip Bar Grill for a 1 PM lunch (about 1 hour)
- Finally, we will head home through Knights Landing and again through Nicolas (about 1 hour 20 min).

Please remember to bring your COVID Vaccine card or a copy of your card with you. We will check that all participants are fully vaccinated.

We have room for 20 cars, 40 people.

Hope to see you then!

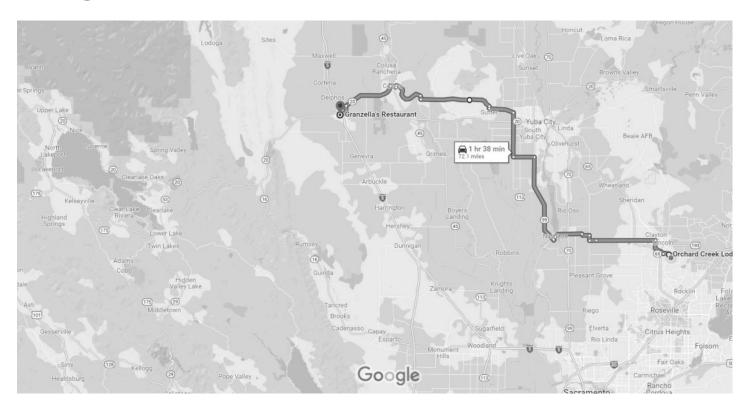


Leg # 1

Google Maps

Orchard Creek Lodge to Granzella's Restaurant

Drive 72.1 miles, 1 hr 38 min



Map data ©2021 Google 5 mi ■

Orchard Creek Lodge

965 Orchard Creek Ln, Lincoln, CA 95648

From Orchard Creek Lodge, Turn Left onto Dell Webb Blvd and go 0.8 Miles

Take Nicolaus Rd, CA-99 N, S Township Rd, Butte House Rd, ... and State Hwy 20 W to 6th St in Williams

1 hr 39 min (71.9 mi)

Ļ	5.	Turn right onto E Joiner Pkwy	2 6 mi
4	6.	. Use the left 2 lanes to turn left onto Nicolaus R	
t	7.	Continue onto Marcum Rd	8.4 mi
			1.0 1111

L	8. Turn right onto Pleasant G		
٦	9. Turn left onto Nicolaus Av	0.8 mi	
4	10. Turn left to stay on Nicol	aus Ave	
1	11. Continue onto Garden H	 3.9 mi	
4	12. Turn left	0.4 mi	
*	13. Merge onto CA-99 N	0.3 mi	
4	14. Turn left onto Oswald Rd	12.8 mi	
Γ,	15. Turn right onto S Townsh	3.0 mi	
•	16. Turn left onto Butte House	6.3 mi	
		3.6 mi	
ľ	17. Turn right onto Acacia Av	0.3 mi	
ר	Acacia Ave turns slightly Rd		
Ļ	19. Turn right onto Marty Rd	10.2 mi	
t	20. Continue onto Butte Slou	ugh Rd	
4	21. Turn left onto River Rd	5.1 mi	Look left! The bridge railing hides the
t	22. Continue onto Bridge St	0.2 mi	cross traffic.
Γ*	23. Turn right onto CA-45 N/	•	Traffic on Hwy 20 turning in front of you does not have a stop sign.
٩	24. Turn left onto State Hwy Continue to follow State Hwy	20 W	
4	25. Turn left onto Husted Rd	7.5 mi	
Ļ	26. Turn right onto E St	1.0 mi	
	Pass by Burger King (on the r	Ight in 0.8 mi)	

—— 1 min (472 ft)

Continue on 6th St to your destination

Γ,	27. Turn right onto 6th St	2026
r	28. Turn right ① Destination will be on the right	328 ft
	- Destination will be on the right	144 ft

Granzella's Restaurant

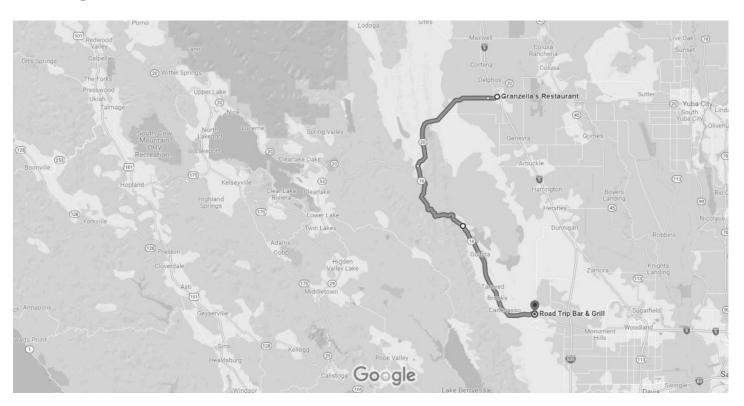
451 6th St, Williams, CA 95987

Leg # 2

Google Maps

Granzella's Restaurant to Road Trip Bar & Grill

Drive 51.5 miles, 1 hr 1 min



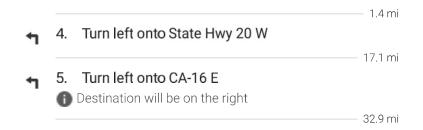
Map data ©2021 Google 5 mi

L

Granzella's Restaurant

451 6th St, Williams, CA 95987

From wherever you parked, follow your group back to Business 20 and turn right.



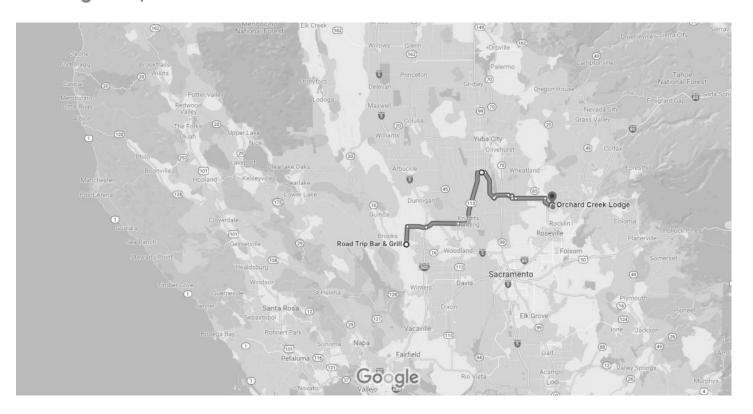
Road Trip Bar & Grill

24989 CA-16, Capay, CA 95607

Google Maps

Road Trip Bar & Grill to Orchard Creek Lodge

Drive 68.1 miles, 1 hr 20 min



Map data ©2021 Google 10 mi ■

Road Trip Bar & Grill

24989 CA-16, Capay, CA 95607

Take Co Rd 85, Co Rd 14, Co Hwy E10, CA-113 N, ... and Nicolaus Ave to Orchard Creek Ln in Lincoln

		1 hr 21 min	(67.9 mi)
1	1.		
4	2.	Turn left onto Co Rd 85	— 56 ft
Ļ	3.	Turn right onto Co Rd 14	— 5.1 mi
†	4.	Continue onto Co Hwy E10	— 5.5 mi
Ħ	5.	Turn left onto CA-113 N	— 9.6 mi
*	6.	Turn right to merge onto CA-99 S toward Sacramento	- 19.8 mi
r	7.	Take the exit toward Nicolaus	— 8.3 mi
Ļ	8.	Turn right onto Garden Hwy	— 0.3 mi
			— 0.6 mi

County Road 85 is a turn to the left from CA 16, almost right in front of the restaurant.

Watch for traffic coming from both directions when making left turns on 113! The group leaders will slow and wait for everyone to get through the turns.

1	_	Continue onto 1st St/Nicolaus Ave Continue to follow Nicolaus Ave	
Ļ	10.	Turn right to stay on Nicolaus Ave	3.9 mi
Ļ	11.	Turn right onto Pleasant Grove Rd	——— 1.2 mi
4	12.	Turn left onto Marcum Rd	0.8 mi
1	13.	Continue onto Nicolaus Ave	1.0 mi

Turn right on Nelson Lane, get on Hwy 65 and head home as you wish.

If you still have a borrowed club radio, please return to Tom Breckon any time next week.